

December 4, 2023

Torres Martinez Desert Cahuilla Indians Michael Mirelez Cultural Resource Coordinator P.O. Box 1160 Thermal, CA 92274

RE: Tribal Cultural Resources under the California Environmental Quality Act, Assembly Bill 52

Dear Coordinator Mirelez,

The City of Garden Grove Planning Services Division is issuing this formal notification of the proposed project. Below please find a description of the project: its location, lead agency contact information, a map showing the project location, aerial map of the project site, and the proposed project site plan.

Project Name: Newhope & Garden Grove Residential Project

Project Location:

- 12828 Newhope Street, Garden Grove, California 92840.
- Assessor parcel number for the property is 090-671-07

(See Figure 1, Project Location Map and Figure 2, Project Aerial Map.)

Project Description: The project is an infill development that would construct 15 single-family detached residential structures on a 0.88-acre property currently occupied by a single family house, with miscellaneous structures, trees and shrubs. No underground facilities, other than project utilities, would be constructed as part of the project. (See Figure 3, Proposed Project Site Plan)

Lead Agency Contact Information:

Sincerely,

City of Garden Grove

Priit Kaskla, AICP, Associate Planner

Enclosures:

Map of Project Location

Aerial Map

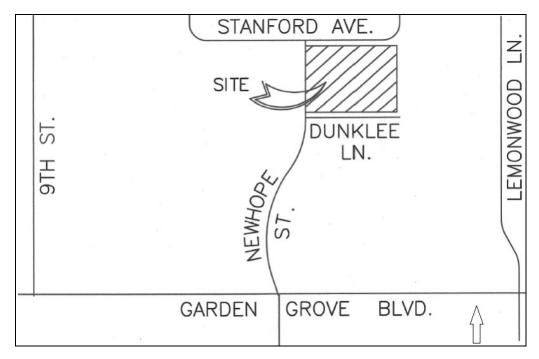


Figure 1. Project Site Location Map



Figure 2. Project Aerial Map

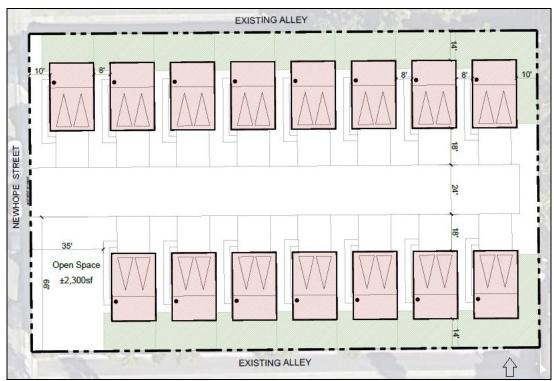


Figure 3. Proposed Project Site Pan



December 4, 2023

Gabrieleno Band of Mission Indians - Kizh Nation Andrew Salas, Chairperson P.O. Box 393 Covina, CA 91723

RE: Tribal Cultural Resources under the California Environmental Quality Act, Assembly Bill 52

Dear Chairperson Salas,

The City of Garden Grove Planning Services Division is issuing this formal notification of the proposed project. Below please find a description of the project: its location, lead agency contact information, a map showing the project location, aerial map of the project site, and the proposed project site plan.

Project Name: Newhope & Garden Grove Residential Project

Project Location:

- 12828 Newhope Street, Garden Grove, California 92840.
- Assessor parcel number for the property is 090-671-07

(See Figure 1, Project Location Map and Figure 2, Project Aerial Map.)

Project Description: The project is an infill development that would construct 15 single-family detached residential structures on a 0.88-acre property currently occupied by a single family house, with miscellaneous structures, trees and shrubs. No underground facilities, other than project utilities, would be constructed as part of the project. (See Figure 3, Proposed Project Site Plan)

Lead Agency Contact Information:

Sincerely,

City of Garden Grove

Priit Kaskla, AICP, Associate Planner

Enclosures:

Map of Project Location

Aerial Map




Figure 1. Project Site Location Map



Figure 2. Project Aerial Map




Figure 3. Proposed Project Site Pan



December 4, 2023

Gabrielino Tongva Linda Candelaria. Chairperson 80839 Camino Santa Juliana Indio, CA 92203

RE: Tribal Cultural Resources under the California Environmental Quality Act, Assembly Bill 52

Dear Chairperson Candelaria,

The City of Garden Grove Planning Services Division is issuing this formal notification of the proposed project. Below please find a description of the project: its location, lead agency contact information, a map showing the project location, aerial map of the project site, and the proposed project site plan.

Project Name: Newhope & Garden Grove Residential Project

Project Location:

- 12828 Newhope Street, Garden Grove, California 92840.
- Assessor parcel number for the property is 090-671-07

(See Figure 1, Project Location Map and Figure 2, Project Aerial Map.)

Project Description: The project is an infill development that would construct 15 single-family detached residential structures on a 0.88-acre property currently occupied by a single family house, with miscellaneous structures, trees and shrubs. No underground facilities, other than project utilities, would be constructed as part of the project. (See Figure 3, Proposed Project Site Plan)

Lead Agency Contact Information:

Sincerely,

City of Garden Grove

Priit Kaskla, AICP, Associate Planner

Enclosures:

Map of Project Location

Aerial Map




Figure 1. Project Site Location Map



Figure 2. Project Aerial Map




Figure 3. Proposed Project Site Pan



December 4, 2023

Gabrielino Tongva Indians of California Tribal Council Robert F. Dorame, Chairperson P.O. Box 490 Bellflower, CA 90707

RE: Tribal Cultural Resources under the California Environmental Quality Act, Assembly Bill 52

Dear Chairperson Dorame,

The City of Garden Grove Planning Services Division is issuing this formal notification of the proposed project. Below please find a description of the project: its location, lead agency contact information, a map showing the project location, aerial map of the project site, and the proposed project site plan.

Project Name: Newhope & Garden Grove Residential Project

Project Location:

- 12828 Newhope Street, Garden Grove, California 92840.
- Assessor parcel number for the property is 090-671-07

(See Figure 1, Project Location Map, and Figure 2, Project Aerial Map.)

Project Description: The project is an infill development that would construct 15 single-family detached residential structures on a 0.88-acre property currently occupied by a single family house, with miscellaneous structures, trees and shrubs. No underground facilities, other than project utilities, would be constructed as part of the project. (See Figure 3, Proposed Project Site Plan)

Lead Agency Contact Information:

Sincerely,

City of Garden Grove

Priit Kaskla, AICP, Associate Planner

Enclosures:

Map of Project Location

Aerial Map




Figure 1. Project Site Location Map



Figure 2. Project Aerial Map




Figure 3. Proposed Project Site Pan



December 4, 2023

Gabrielino-Tongva Tribe Charles Alvarez, Councilmember 23454 Vanowen St. West Hills, CA 91307

RE: Tribal Cultural Resources under the California Environmental Quality Act, Assembly Bill 52

Dear Councilmember Alvarez,

The City of Garden Grove Planning Services Division is issuing this formal notification of the proposed project. Below please find a description of the project: its location, lead agency contact information, a map showing the project location, aerial map of the project site, and the proposed project site plan.

Project Name: Newhope & Garden Grove Residential Project

Project Location:

- 12828 Newhope Street, Garden Grove, California 92840.
- Assessor parcel number for the property is 090-671-07

(See Figure 1, Project Location Map and Figure 2, Project Aerial Map.)

Project Description: The project is an infill development that would construct 15 single-family detached residential structures on a 0.88-acre property currently occupied by a single family house, with miscellaneous structures, trees and shrubs. No underground facilities, other than project utilities, would be constructed as part of the project. (See Figure 3, Proposed Project Site Plan)

Lead Agency Contact Information:

Sincerely,

City of Garden Grove

Priit Kaskla, AICP, Associate Planner

Enclosures:

Map of Project Location

Aerial Map




Figure 1. Project Site Location Map



Figure 2. Project Aerial Map




Figure 3. Proposed Project Site Pan



December 4, 2023

Gabrielino /Tongva Nation Sandonne Goad, Chairperson 106 1/2 Judge John Aiso St., #231 Los Angeles , CA 90012

RE: Tribal Cultural Resources under the California Environmental Quality Act, Assembly Bill 52

Dear Chairperson Goad,

The City of Garden Grove Planning Services Division is issuing this formal notification of the proposed project. Below please find a description of the project: its location, lead agency contact information, a map showing the project location, aerial map of the project site, and the proposed project site plan.

Project Name: Newhope & Garden Grove Residential Project

Project Location:

- 12828 Newhope Street, Garden Grove, California 92840.
- Assessor parcel number for the property is 090-671-07

(See Figure 1, Project Location Map and Figure 2, Project Aerial Map.)

Project Description: The project is an infill development that would construct 15 single-family detached residential structures on a 0.88-acre property currently occupied by a single family house, with miscellaneous structures, trees and shrubs. No underground facilities, other than project utilities, would be constructed as part of the project. (See Figure 3, Proposed Project Site Plan)

Lead Agency Contact Information:

Sincerely,

City of Garden Grove Priit Kaskla, AICP, Associate Planner

Enclosures:

Map of Project Location Aerial Map Proposed Project Site Plan




Figure 1. Project Site Location Map



Figure 2. Project Aerial Map




Figure 3. Proposed Project Site Pan



December 4, 2023

Juaneno Band of Mission Indians- Acjachemen Nation Christopher "Walking Thunder" Granado Director of Native American Monitoring Four Directions Education 26671 Paseo Tecate San Juan Capistrano, CA 92675

RE: Tribal Cultural Resources under the California Environmental Quality Act, Assembly Bill 52

Dear Director Granado,

The City of Garden Grove Planning Services Division is issuing this formal notification of the proposed project. Below please find a description of the project: its location, lead agency contact information, a map showing the project location, aerial map of the project site, and the proposed project site plan.

Project Name: Newhope & Garden Grove Residential Project

Project Location:

- 12828 Newhope Street, Garden Grove, California 92840.
- Assessor parcel number for the property is 090-671-07

(See Figure 1, Project Location Map and Figure 2, Project Aerial Map.)

Project Description: The project is an infill development that would construct 15 single-family detached residential structures on a 0.88-acre property currently occupied by a single family house, with miscellaneous structures, trees and shrubs. No underground facilities, other than project utilities, would be constructed as part of the project. (See Figure 3, Proposed Project Site Plan)

Lead Agency Contact Information:

Sincerely,

City of Garden Grove

Priit Kaskla, AICP, Associate Planner

Enclosures:

Map of Project Location

Aerial Map

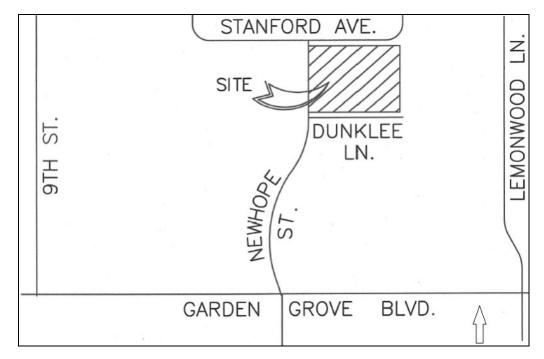


Figure 1. Project Site Location Map



Figure 2. Project Aerial Map




Figure 3. Proposed Project Site Pan



December 4, 2023

Soboba Band of Luiseno Indians Joseph Ontiveros, Cultural Resource Director PO BOX 487 San Jacinto, CA 92581

RE: Tribal Cultural Resources under the California Environmental Quality Act, Assembly Bill 52

Dear Director Ontiveros,

The City of Garden Grove Planning Services Division is issuing this formal notification of the proposed project. Below please find a description of the project: its location, lead agency contact information, a map showing the project location, aerial map of the project site, and the proposed project site plan.

Project Name: Newhope & Garden Grove Residential Project

Project Location:

- 12828 Newhope Street, Garden Grove, California 92840.
- Assessor parcel number for the property is 090-671-07

(See Figure 1, Project Location Map and Figure 2, Project Aerial Map.)

Project Description: The project is an infill development that would construct 15 single-family detached residential structures on a 0.88-acre property currently occupied by a single family house, with miscellaneous structures, trees and shrubs. No underground facilities, other than project utilities, would be constructed as part of the project. (See Figure 3, Proposed Project Site Plan)

Lead Agency Contact Information:

Sincerely,

City of Garden Grove

Priit Kaskla, AICP, Associate Planner

Enclosures:

Map of Project Location

Aerial Map




Figure 1. Project Site Location Map



Figure 2. Project Aerial Map




Figure 3. Proposed Project Site Pan



December 4, 2023

Tongva Sam Dunlap

RE: Tribal Cultural Resources under the California Environmental Quality Act, Assembly Bill 52

Dear Mr. Dunlap,

The City of Garden Grove Planning Services Division is issuing this formal notification of the proposed project. Below please find a description of the project: its location, lead agency contact information, a map showing the project location, aerial map of the project site, and the proposed project site plan.

Project Name: Newhope & Garden Grove Residential Project

Project Location:

- 12828 Newhope Street, Garden Grove, California 92840.
- Assessor parcel number for the property is 090-671-07

(See Figure 1, Project Location Map and Figure 2, Project Aerial Map.)

Project Description: The project is an infill development that would construct 15 single-family detached residential structures on a 0.88-acre property currently occupied by a single family house, with miscellaneous structures, trees and shrubs. No underground facilities, other than project utilities, would be constructed as part of the project. (See Figure 3, Proposed Project Site Plan)

Lead Agency Contact Information:

Sincerely,

City of Garden Grove

Priit Kaskla, AICP, Associate Planner

Enclosures:

Map of Project Location

Aerial Map




Figure 1. Project Site Location Map



Figure 2. Project Aerial Map




Figure 3. Proposed Project Site Pan